# Know Your Block

 $\bullet \bullet \bullet$ 

Port Towns Youth Council



## Brittney Drakeford

Outreach Specialist Creating a 21st Century Zoning Ordinance



## Bryan Barnett-Woods

Transportation Planner Creating a 21st Century Zoning Ordinance



## Tiffany Williams-Jennings

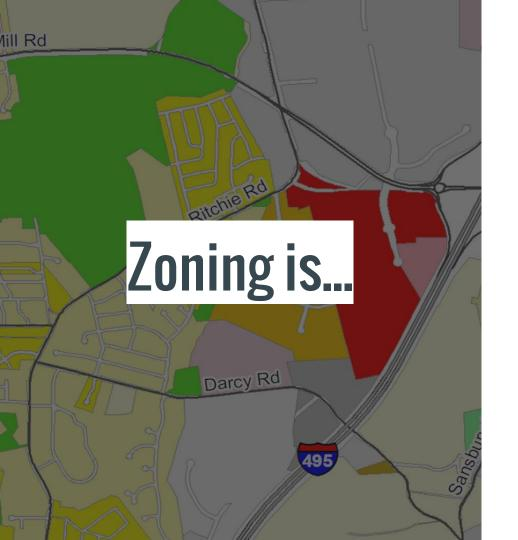
Planner Coordinator Creating a 21st Century Zoning Ordinance



## Valecia Wilson


Community Planner Northern Area Prince George's County

# What is Zoning?



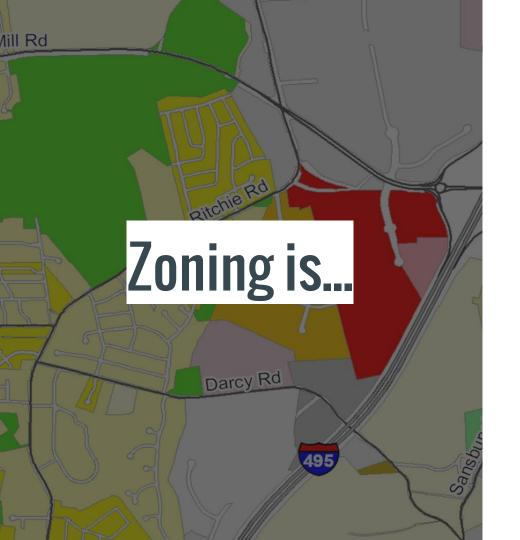
A tool used to control and manage land-use for the health, safety and general welfare of the public.





Zoning Rewrite

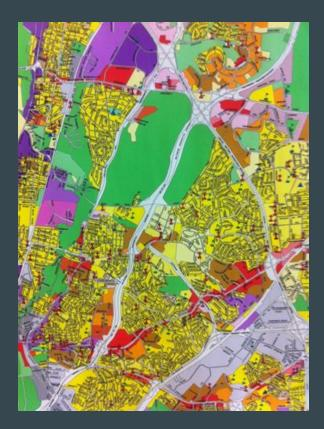
#### The process of regulating the land use and building design within a community.



#### The tool we use to implement our *SHARED* vision for a community.

#### Zoning...

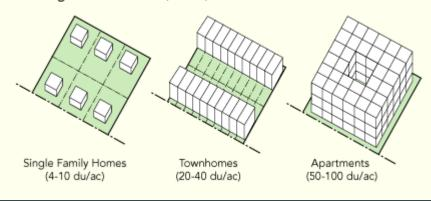
- Divides the County into "Zones" or "Zoning Districts";
- Defines what can be built and what uses are permitted in these Zones



#### Zoning involves...

- Land-Uses
- Density
- Open space
- Parking
- Lot Coverage

Housing Density Dwelling Units Per Acre (du/ac)



**Density**: The measure of population or development on a portion of land

#### Counties can use zoning to

- Guide where people live and work
- Shape the *character or design* of an area.
- Prevent overcrowding of land and over-concentration of people.
- Create opens spaces for recreation safe routes to school
- Protect environment and natural features
- Support stormwater management practices

#### The Zoning Players



# Zoning in the Port Towns

 $\bullet \bullet \bullet$ 

Let's Take a Trip

# Why Rewrite the Zoning Ordinance?

 $\bullet \bullet \bullet$ 

Learn Why

## **Blocks and Lots**

 $\bullet \bullet \bullet$ 

Play Online



CONTACT US

@ZonePGC y /ZonePGC f zoningpgc@ppd.mncppc.org ≥